523.71 ACRES CHARLES MIX COUNTY LAND - FRIDAY, NOVEMBER 11TH AT 10:30AM -



"We Sell The Earth And Everything On It!" 800.251.3111 | Marion, SD | WiemanAuction.com Wieman Land & Auction Inc., 44628 SD HWY 44, Marion SD 57043



523.71 ACRES CHARLES MIX COUNTY LAND AUCTION

On behalf of the Van Vuuren Revocable Living Trust, we will offer this excellent opportunity of Rhoda Township land in 4 different tracts at the Platte Community Building on:

FRIDAY, NOVEMBER 11th - 10:30 AM

TRACT 1: +-149.51 Acres

Property Location: From Platte, go 2 Miles East on Hwy 44 and 5 Miles South on 369th Ave **LEGAL:** SE ¹/₄ of Section 7-98-67, Charles Mix County, SD.

- The FSA shows 100.45 acres tillable with the balance in pasture/hay ground
- Weighted average productivity rating is 62.4 with the 3 predominant soil types being DeGrey-Jerauld silt loams, Eakin-DeGrey silt loams, and Eakin-Ethan complex
- 2021 RE taxes payable in 2022 are \$2,128.34

TRACT 2: +-80 Acres

Property Location: From Platte, go 2 Miles East on Hwy 44 and 5 Miles South on 369th Ave and 1 Mile East **LEGAL:** E ¹/₂ of SE ¹/₄ of Section 8-98-67, Charles Mix County, SD.

- The FSA shows 71.16 acres tillable and the balance of the land in low lying land and ROW
- Weighted average productivity rating is 58.9 with the 3 predominant soil types being Highmore-Walke silt loams, DeGrey-Jerauld silt loams, and DeGrey-Walke silt loams
- 2021 RE taxes payable in 2022 are \$1,004.10

TRACT 3: +-141.65 Acres

Property Location: From Platte, go 2 Miles East on Hwy 44 and 6 Miles South on 369th Ave **LEGAL:** SW ¹/₄ of Section 17-98-67 except Tract 1 of VanVuuren Addition in said SW ¹/₄ of Section 17, Charles Mix County, SD.

- The FSA shows 59.93 acres tillable with the tillable acres having a soil rating of 73.6 and the balance in native grasses and ROW.
- Weighted average productivity rating is 59.4 with the 3 predominant soil types being Eakin-DeGrey silt loams and Eakin-Ethan complex
- Pasture includes a rural water tap
- 2021 RE taxes payable in 2022 are \$2,074.40

TRACT 4: +-152.55 Acres

Property Location: From Hwy 44 & Hwy 50 Junction, go 6 Miles South or 3 North of Geddes SD on Hwy 50 **LEGAL:** SE ¹/₄ of Section 13-98-67 except Lot H-1 and except Outlot J-1, Charles Mix County, SD.

- The FSA shows 105.79 acres tillable with the balance being in pasture and ROW
- Weighted average productivity rating is 75.4 with the 3 predominant soil types being Eakin-Ethan complex, Onita-Hoven silt loams, and Highmore-Walke silt loams.
- Pasture includes a rural water tap
- 2021 RE taxes payable in 2022 are \$2,211.34

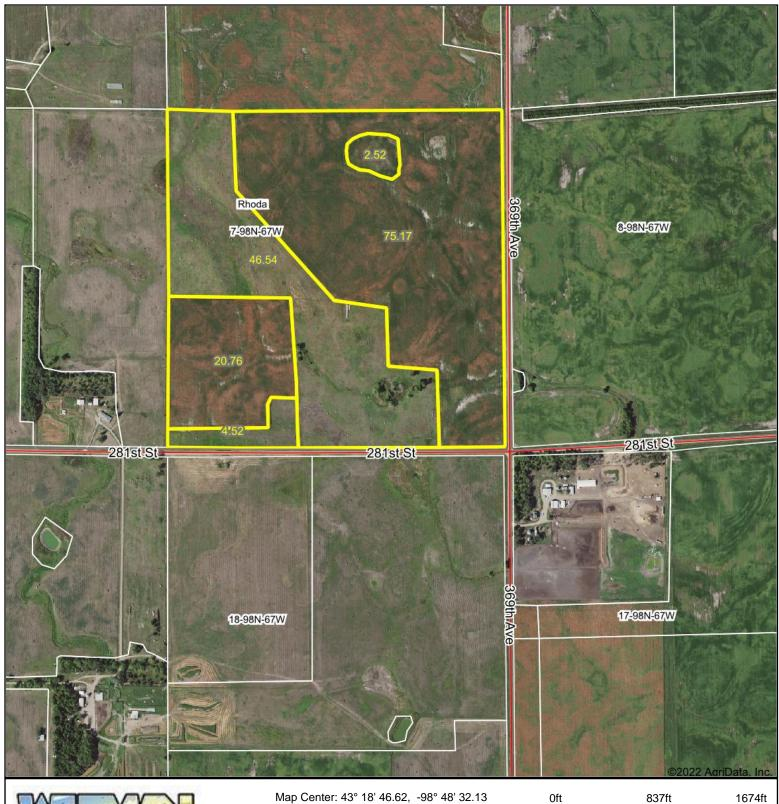
TERMS: Cash Sale with a 10% non-refundable down payment on sale day and the balance on or before December 30th, 2022. A trustees deed will be provided. Closing costs and title insurance will be split 50/50 between buyer and seller. Buyers will take possession on March 1st, 2023 and will have full operating privileges for the 2023 crop year. Buyer responsible for all 2023 taxes due in 2024. Sold subject to confirmation of the trustees and any easement of record. Wieman Land & Auction Co., Inc. is representing the seller in this transaction. All tracts will be offered individually and not combined!

For an information packet, go to <u>www.wiemanauction.com</u> or call Wieman Land & Auction at 800-251-3111 if you would like us to mail you a color brochure. We invite you to check out these parcels at your convenience or call Vernon for private showing. **NOTE:** Auction will be held at the Platte Community Building on Main Street in Platte, SD. Come prepared to buy!

Van Vuuren Revocable Living Trust For info or showing contact Vernon – 605-201-4601

Wieman Land & Auction Co., Inc. Marion SD 800-251-3111 Auctioneers/RE Brokers www.wiemanauction.com Bradley Kerner Closing Attorney Armour, SD 605-724-2313

Aerial Map

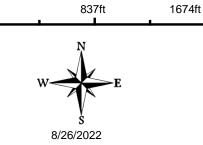


AU N CT



Map Center: 43° 18' 46.62, -98° 48' 32.13

7-98N-67W **Charles Mix County** South Dakota



Field borders provided by Farm Service Agency as of 5/21/2008.

71

34

73

75

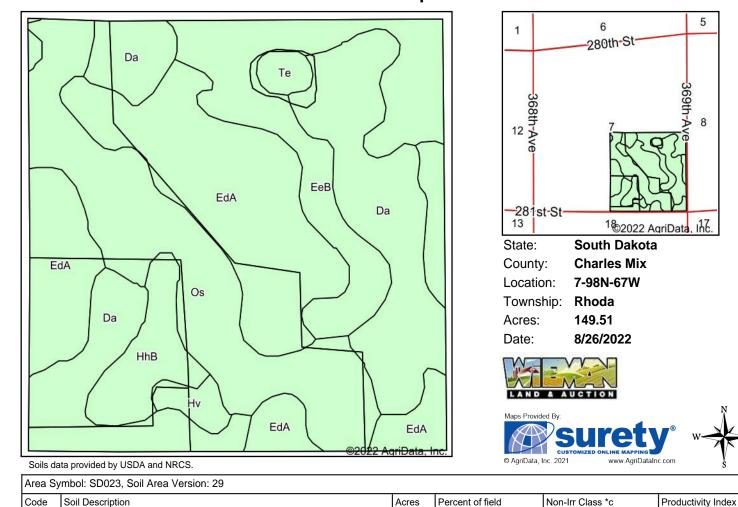
91

15

56

62.4

Soils Map



30.4%

26.1%

20.3%

lle IVs

llc

lle lle

Vls

IVw

2.60

45.51

38.99

30.40

			Weighted Average	
Те	Tetonka silt loam, 0 to 1 percent slopes	1.71	1.1%	
Ηv	Hoven silt loam, 0 to 1 percent slopes	2.20	1.5%	
HhB	Highmore silt loam, 2 to 6 percent slopes	7.39	4.9%	
EeB	Eakin-Ethan complex, 2 to 6 percent slopes	23.31	15.6%	

*c: Using Capabilities Class Dominant Condition Aggregation Method Soils data provided by USDA and NRCS.

Eakin-DeGrey silt loams, 0 to 4 percent slopes

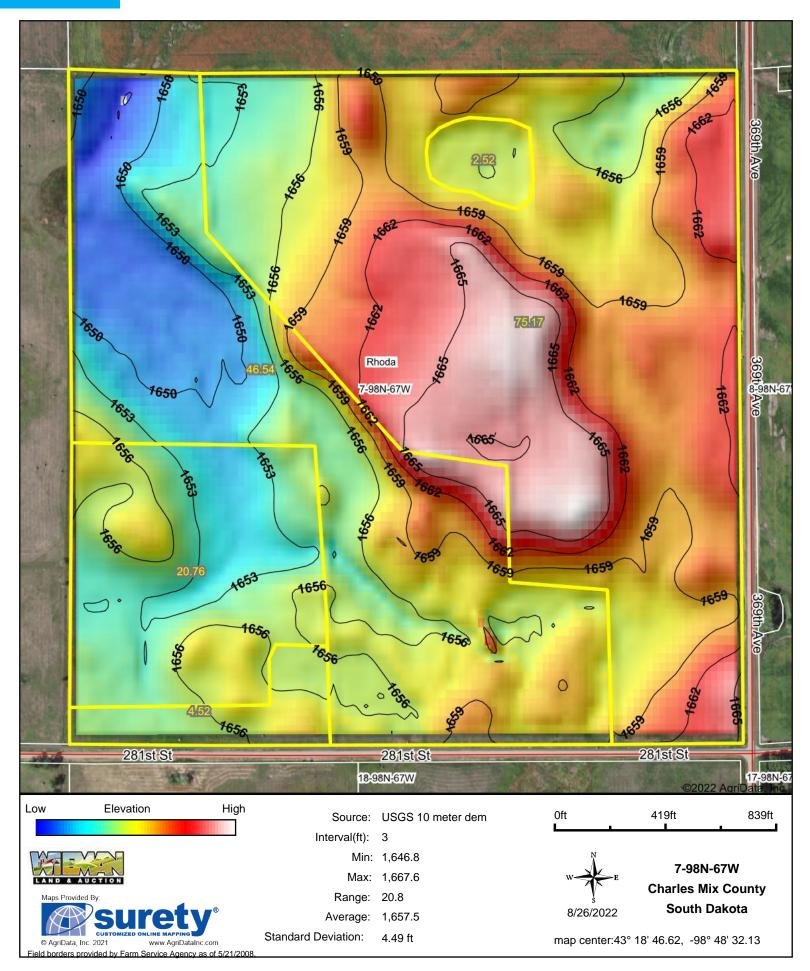
DeGrey-Jerauld silt loams

Onita-Hoven silt loams

EdA

Da

Os







Common Land Unit PLSS

Non-Cropland $\overline{}$ Cropland

Wetland Determination

- Restricted
- ∇ Limited
- Exempt from Conservation 20
- **Compliance Provisions**

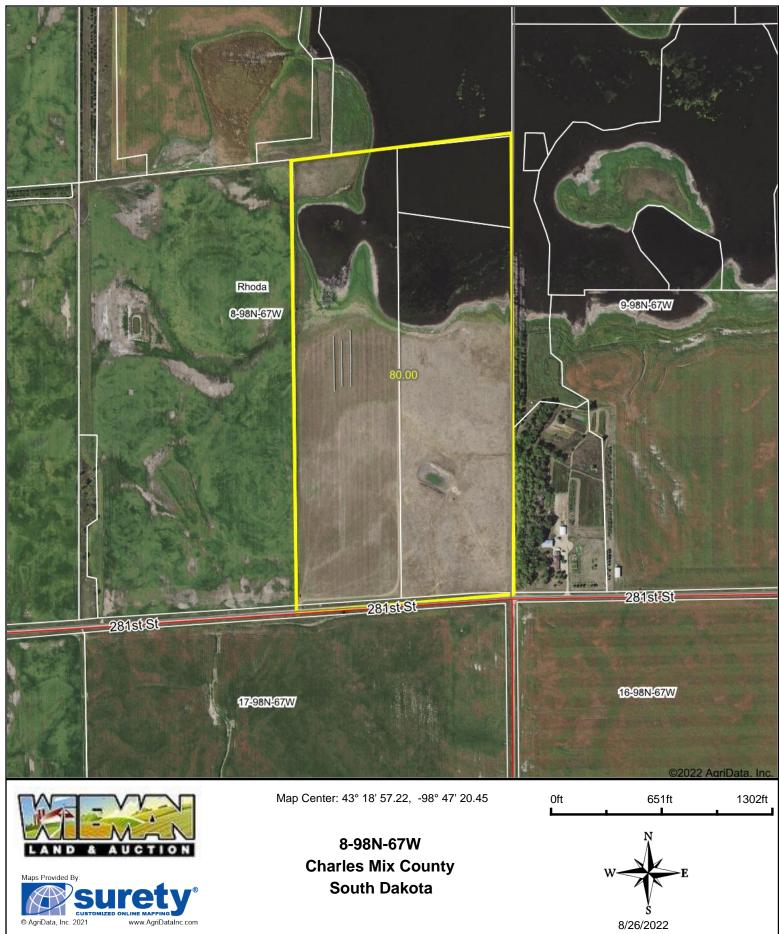
Unless otherwise noted. crops listed below are: Non-irrigated Intended for Grain Producer initial Date Com = Yellow Soybeans = Common Wheat - HRS or HRW Sunflowers = Oil or Non-oil

2022 Program Year Map Created April 13, 2022 Farm 7224

7-98N-67W-Charles Mix

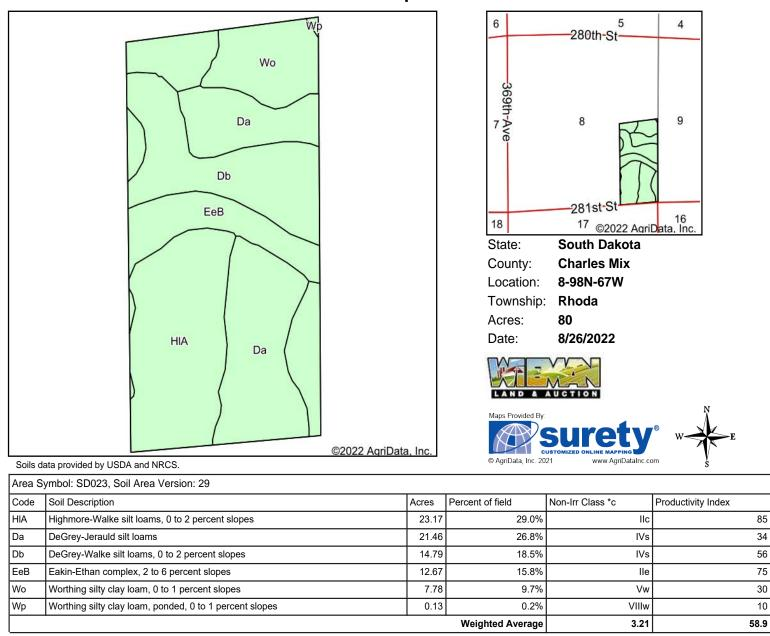
United States Department of Agriculture (USDA) Farm Service Agency (FSA) maps are for FSA Program administration only. This map does not represent a legal survey or reflect actual ownership; rather it depicts the information provided directly from the producer and/or National Agricultural Imagery Program (NAIP) imagery. The producer accepts the data 'as is' and assumes all risks associated with its use. USDA-FSA assumes no responsibility for actual or consequential damage incurred as a result of any user's reliance on this data outside FSA Programs. Wetland identifiers do not represent the size, shape, or specific determination of the area. Refer to your original determination (CPA-026 and attached maps) for exact boundaries and determinations or contact USDA Natural Resources Conservation Service (NRCS).

Aerial Map



Field borders provided by Farm Service Agency as of 5/21/2008.

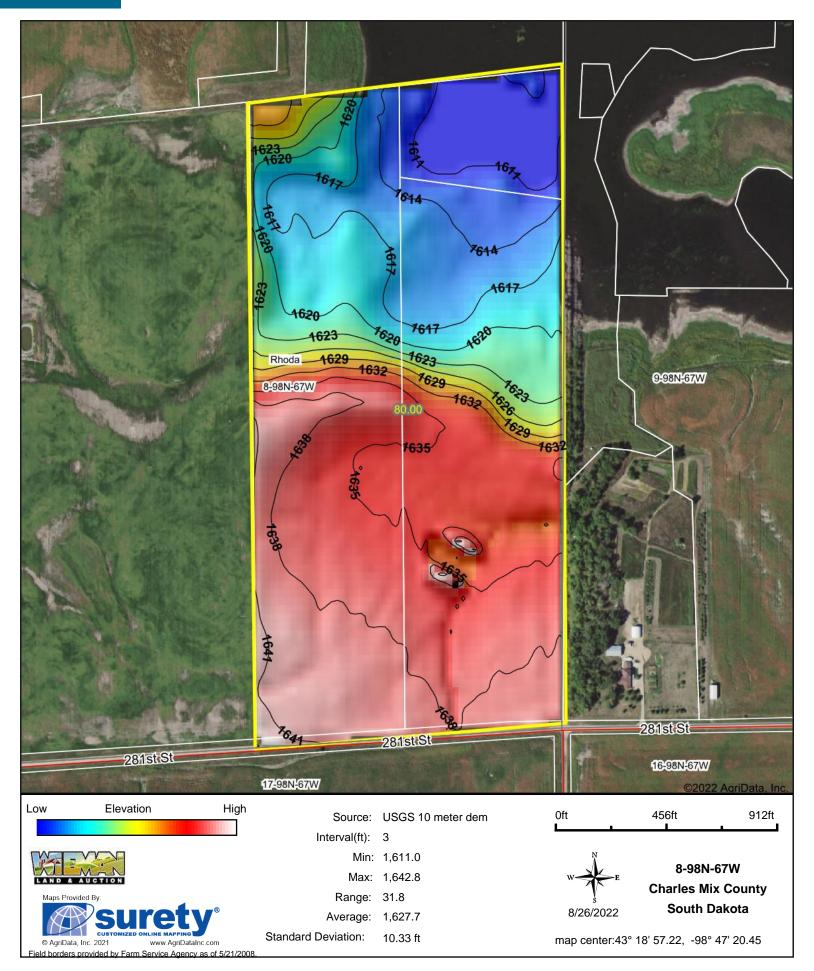
Soils Map



*c: Using Capabilities Class Dominant Condition Aggregation Method Soils data provided by USDA and NRCS.

TRACT 2

Topography Hillshade







Non-Cropland Cropland

Wetland Determination

- . Restricted
- ∇ Limited
- Exempt from Conservation

PLSS

Compliance Provisions

Unless otherwise noted, crops listed below are: Non-irrigated Intended for Grain Producer initial Date Corn = Yellow Soybeans = Common Wheat - HRS or HRW Sunflowers = Oil or Non-oil

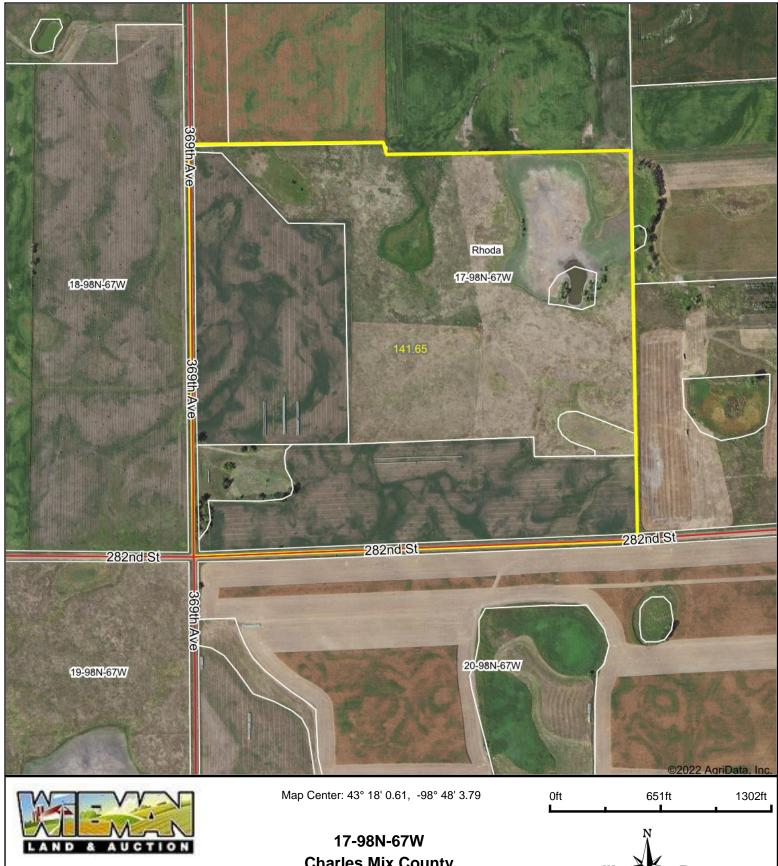
2022 Program Year Map Created April 13, 2022 Farm 7224

8-98N-67W-Charles Mix

United States Department of Agriculture (USDA) Farm Service Agency (FSA) maps are for FSA Program administration only. This map does not represent a legal survey or reflect actual ownership; rather it depicts the information provided directly from the producer and/or National Agricultural Imagery Program (NAIP) imagery. The producer accepts the data 'as is' and assumes all risks associated with its use. USDA-FSA assumes no responsibility for actual or consequential damage incurred as a result of any user's reliance on this data outside FSA Programs. Wetland identifiers do not represent the size, shape, or specific determination of the area. Refer to your original determination (CPA-026 and attached maps) for exact boundaries and determinations or contact USDA Natural Resources Conservation Service (NRCS).

TRACT 3

Aerial Map



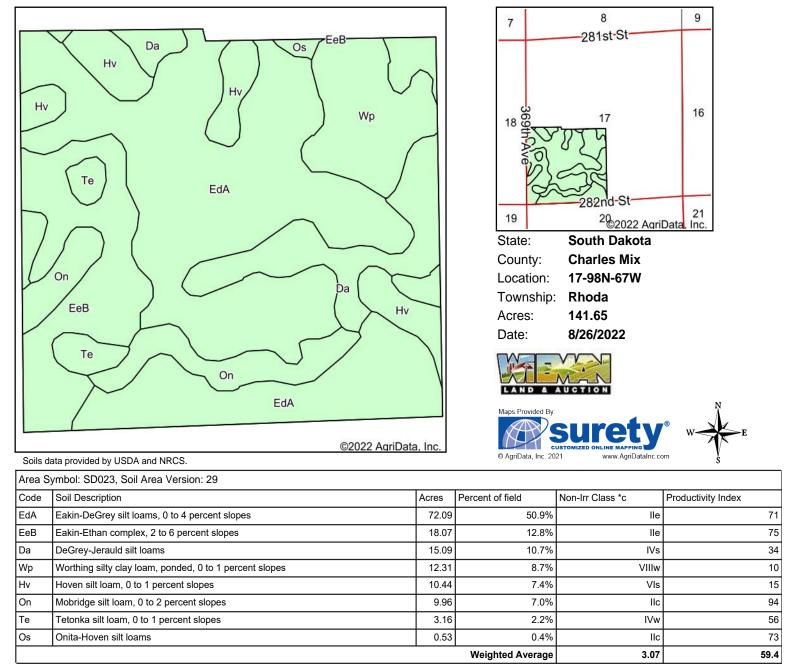
Maps Provided By.
Support Device Applied Contract of C

Charles Mix County South Dakota



Field borders provided by Farm Service Agency as of 5/21/2008.

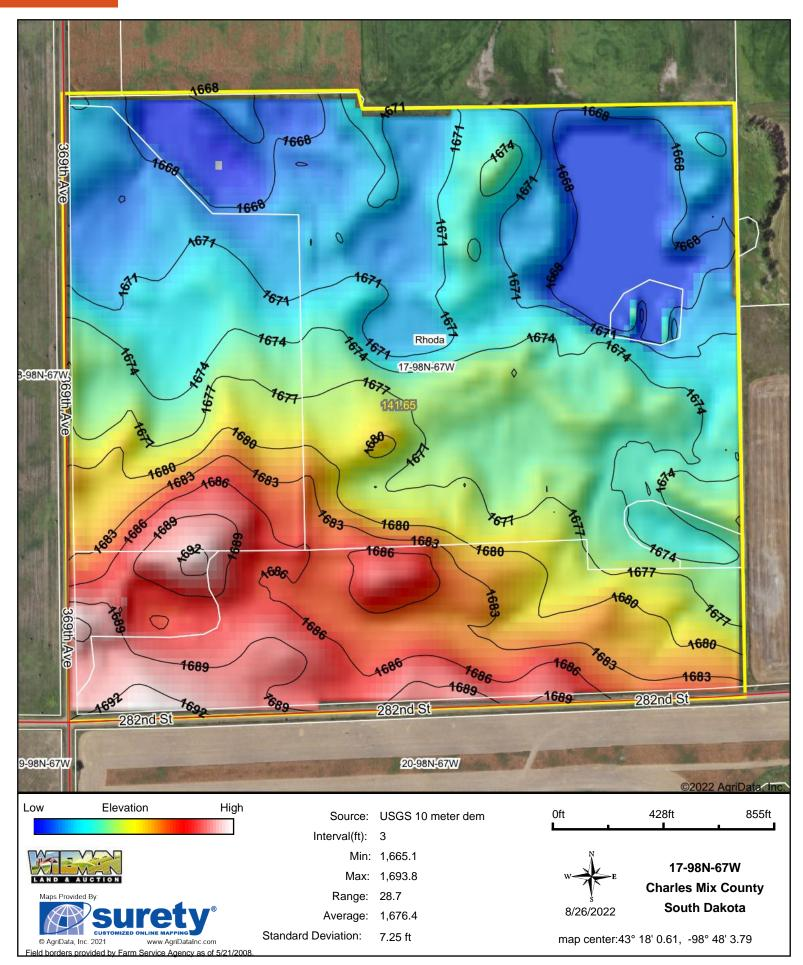
Soils Map



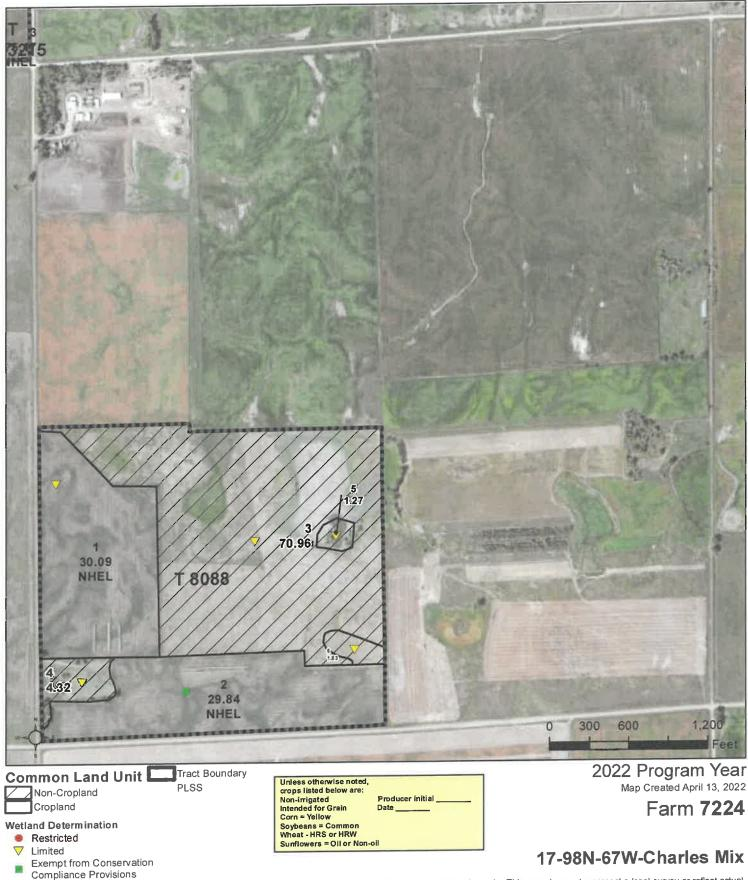
*c: Using Capabilities Class Dominant Condition Aggregation Method Soils data provided by USDA and NRCS.



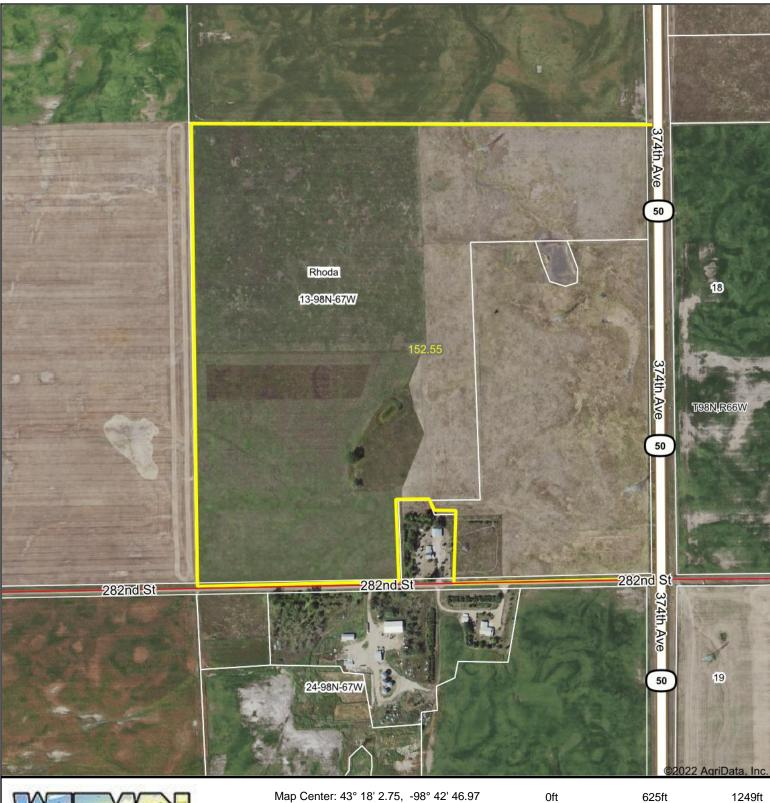
Topography Hillshade







United States Department of Agriculture (USDA) Farm Service Agency (FSA) maps are for FSA Program administration only. This map does not represent a legal survey or reflect actual ownership; rather it depicts the information provided directly from the producer and/or National Agricultural Imagery Program (NAIP) imagery. The producer accepts the data 'as is' and assumes all risks associated with its use. USDA-FSA assumes no responsibility for actual or consequential damage incurred as a result of any user's reliance on this data outside FSA Programs. Wetland identifiers do not represent the size, shape, or specific determination of the area. Refer to your original determination (CPA-026 and attached maps) for exact boundaries and determinations or contact USDA Natural Resources Conservation Service (NRCS).

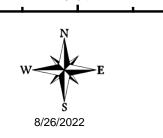






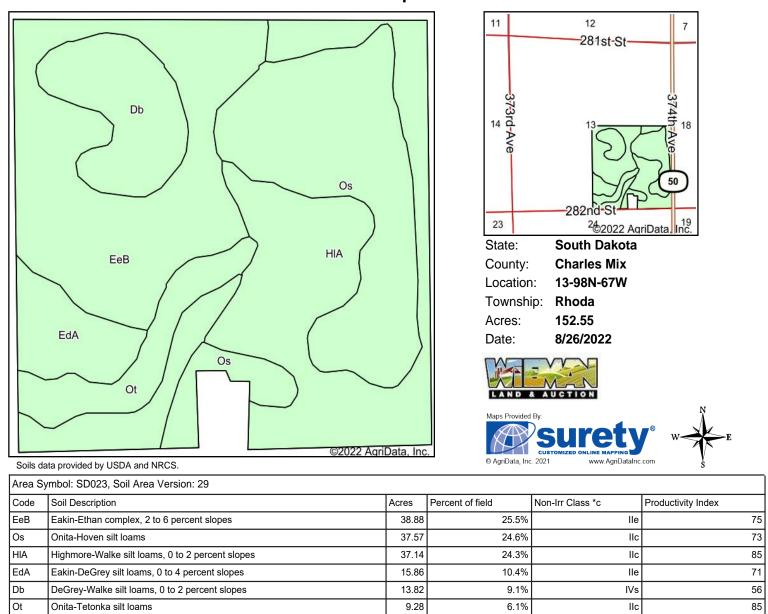
Map Center: 43° 18' 2.75, -98° 42' 46.97

13-98N-67W **Charles Mix County** South Dakota



Field borders provided by Farm Service Agency as of 5/21/2008.

Soils Map



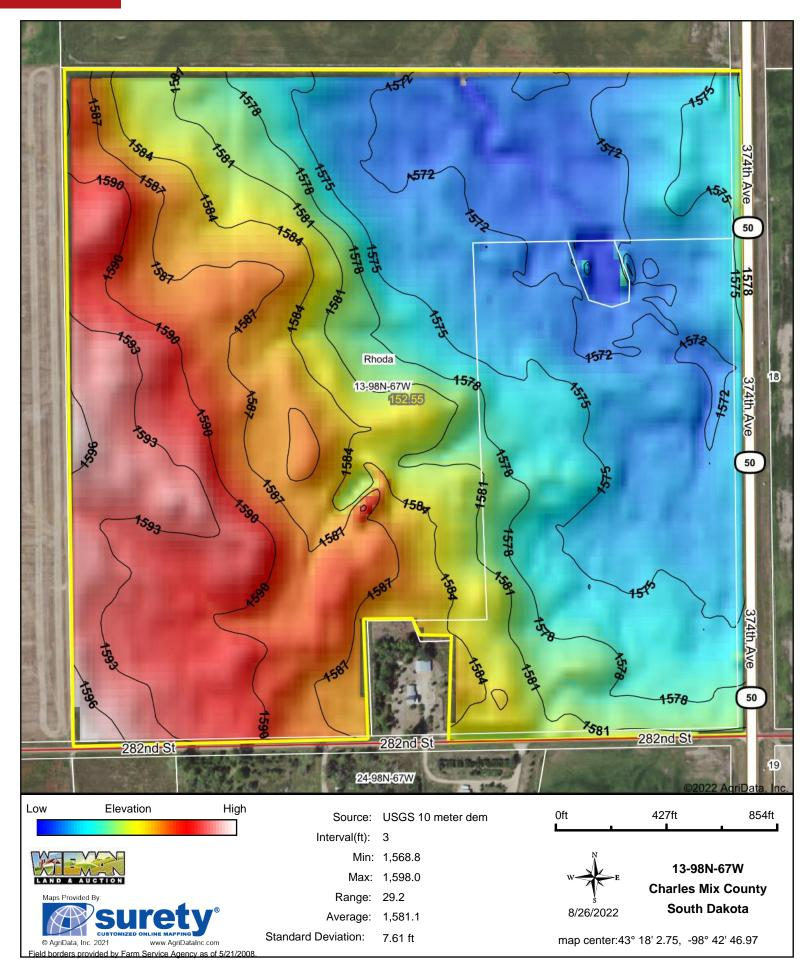
Weighted Average

2.18

75.4

*c: Using Capabilities Class Dominant Condition Aggregation Method Soils data provided by USDA and NRCS.

TRACT 4







Common Land Unit

PLSS

Non-Cropland Cropland

Wetland Determination

- . Restricted
- ∇ Limited
- Exempt from Conservation
- Compliance Provisions

Unless otherwise noted, crops listed below are: Non-irrigated Intended for Grain Producer initial Date Corn = Yellow Soybeans = Common Wheat - HRS or HRW Sunflowers = Oil or Non-oil

2022 Program Year Map Created April 13, 2022 Farm 7224

13-98N-67W-Charles Mix

United States Department of Agriculture (USDA) Farm Service Agency (FSA) maps are for FSA Program administration only. This map does not represent a legal survey or reflect actual ownership; rather it depicts the information provided directly from the producer and/or National Agricultural Imagery Program (NAIP) imagery. The producer accepts the data 'as is' and assumes all risks associated with its use. USDA-FSA assumes no responsibility for actual or consequential damage incurred as a result of any user's reliance on this data outside FSA Programs. Wetland identifiers do not represent the size, shape, or specific determination of the area. Refer to your original determination (CPA-026 and attached maps) for exact boundaries and determinations or contact USDA Natural Resources Conservation Service (NRCS).

SOUTH DAKOTA

CHARLES MIX

Form: FSA-156EZ

See Page 4 for non-discriminatory Statements.

II	SI)

A United States Department of Agriculture Farm Service Agency

FARM: 7224 Prepared : 8/29/22 9:27 AM Crop Year: 2022

Abbreviated 156 Farm Record

Operator Name		: VERNON JAY	VANVUURE						
arms Associate	d with Operator	:							
RP Contract Nu		: None							
Recon ID		: None							
Fransferred From	n	: None		1					
ARCPLC G/I/F EI		: Eligible							
	3 7	-	INCOME VALUES AND	Farmel and Dat		annia 15	ALC: SHEAD	122/1223	15.0045
Constant States	1. 1. 1. 1. 1. 1. 1. 1. 1. 1. 1. 1. 1. 1			Farm Land Dat	T		0	Farm Status	Number Of
Farmland	Cropland	DCP Cropland	WBP	WRP	CRP	GRP	Sugarcane		Tracts
			0.00	0.00	0.00	0.00	0.00	Active	5
State Conservation	Other Conservation	Effective DCP Cropland	Double	Cropped	MPL	Acre Election	EWP	DCP Ag.Rel. Activity	Broken From Native Sod
0.00	0.00		0	0.00	0.00		0.00	0.00	0.00
0.00	0.00							LINE IN THE REAL	Carl Print
		CONTRACTOR IN	(Crop Election Ch	oice				
	ARC Individual			ARC County				oss Coverage	
	None		(CORN, SORGH, SC	YBN			None	
			a ter di an t		ACCULATION OF			41 4 m 1 1 1 1	1.5.168
				DCP Crop Dat	and the second sec	STATES CALLER	LE CONSTRUCTION	View Skitzer	up.
Crop Name		Bas	se Acres	CCC-505 CR Aci		PL	.C Yield		1IP
Contraction of the second	and the second				0.00		127		0
Com							52		
).00	1			
Corn Grain Sorghum Soybeans TOTAL					0.00 0.00 0. 00		52 42		0
Grain Sorghum Soybeans TOTAL TOTAL Tract Number Description FSA Physical Lo ANSI Physical Lo BIA Unit Range HEL Status	ocation : SC .ocation : SC Number : : N⊦	7 98 67 UTH DAKOTA/CH/ UTH DAKOTA/CH/ EL: No agricultural	ARLES MIX commodity pl	NOTES	0.00 9.00				0
Grain Sorghum Soybeans TOTAL TOTAL Tract Number Description FSA Physical Lo ANSI Physical Lo BIA Unit Range HEL Status Wetland Status WL Violations	: SE ocation : SC occation : SC Number : : N⊢ : Tra : No : VA	7 98 67 UTH DAKOTA/CH/ UTH DAKOTA/CH/ EL: No agricultural act contains a wetla ne NVUUREN REVOO ne	ARLES MIX commodity pl nd or farmed v	anted on undetermin wetland	0.00 0.00				0
Grain Sorghum Soybeans TOTAL TOTAL Tract Number Description FSA Physical Lo ANSI Physical Lo BIA Unit Range HEL Status Wetland Status Wetland Status WL Violations Owners Other Producer Recon ID	: SE cotation : SC Number : : N⊢ : Tra : No : VA s : No : No	7 98 67 UTH DAKOTA/CH/ UTH DAKOTA/CH/ EL: No agricultural act contains a wetla ne NVUUREN REVOO ne ne	ARLES MIX commodity pl nd or farmed v CABLE LIVINC	anted on undetermin wetland G TRUST Tract Land Da	b.00 b.00 hed fields			GRP	
Grain Sorghum Soybeans TOTAL TOTAL Tract Number Description FSA Physical Lo ANSI Physical Lo BIA Unit Range HEL Status Wetland Status Wetland Status Wurland Status Owners Other Producer Recon ID Farm Land	: SE cotation : SC Number : : N⊢ : Tra : No : VA s : No : No : No : No : No : No : No : No	7 98 67 UTH DAKOTA/CH/ UTH DAKOTA/CH/ EL: No agricultural act contains a wetla ne NVUUREN REVOO ne ne	ARLES MIX commodity pl nd or farmed v CABLE LIVINC	anted on undetermin wetland G TRUST Tract Land Da WBP	b.00 b.00 hed fields		42	GRP 0.00	
Grain Sorghum Soybeans TOTAL TOTAL Tract Number Description FSA Physical Lo ANSI Physical Lo BIA Unit Range HEL Status Wetland Status Wetland Status WL Violations Owners Other Producer Recon ID	: SE cotation : SC Number : : N⊢ : Tra : No : VA s : No : No : No : No : No : No : No : No	7 98 67 UTH DAKOTA/CH/ UTH DAKOTA/CH/ EL: No agricultural act contains a wetla ne NVUUREN REVOO ne ne d DCP C 5 10 Effective D	ARLES MIX commodity pl nd or farmed v CABLE LIVINC	anted on undetermin wetland G TRUST Tract Land Da	b.00 b.00 hed fields	0	42 RP .00		Sugarcane

SOUTH DAKOTA CHARLES MIX

Form: FSA-156EZ



A United States Department of Agriculture Farm Service Agency

Abbreviated 156 Farm Record

	102 Laboration	DCP (Crop Data			Milester and	
ract 3215 Continue	ed	Base Ac	res	CC-505 CRP Reduction Acres	PLC	field	
		24.	70	0.00	1	27	
Corn		31.		0.00		53	
Grain Sorghum		15.		0.00		42	
Soybeans			.40	0.00			
TOTAL		71	.40	0.00			
	1 S.G. N N N N N N N N		NOTES				
							Service
Tract Number	: 3216		法法国证书书	althe managements			
Description	: SE 13 98	3 67					
FSA Physical Locatio	on : SOUTHI	DAKOTA/CHARLES MIX					
ANSI Physical Locat		DAKOTA/CHARLES MIX					
BIA Unit Range Num							
HEL Status	: NHEL: N	lo agricultural commodity pl	anted on undete	mined fields			
Wetland Status		ntains a wetland or farmed v					
WL Violations	: None						
Owners	: VANVUL	JREN REVOCABLE LIVING	G TRUST				
Other Producers	; None						
Recon ID	: None						
Recontro	and the second second second		Tract Lanc	Data		S. 539-5413	
			WBP	WRP	CRP	GRP	Sugarcane
Farm Land	Cropland	DCP Cropland	0.00	0.00	0.00	0.00	0.00
153.11	105.79	105.79				DCP Ag. Rel	Broken Fro
State Conservation	Other Conservation	Effective DCP Cropland	Double Cropp	ed MPL	EWP	Activity	Native So
0.00	0.00	105.79	0.00	0.00	0.00	0.00	0.00
	NATION OF A DESCRIPTION OF A		Crop Data				
particular states of		Base A		CCC-505 CRP Reduction	PLC	Yield	

		and res one Deduction	
Crop Name	Base Acres	CCC-505 CRP Reduction Acres	PLC Yield
	25.80	0.00	127
Corn	36.10	0.00	52
Grain Sorghum		0.00	42
Soybeans	4.90		
τοται	66.80	0.00	

TOTAL

NOTES

Form: FSA-156EZ

USI

United States Department of Agriculture Farm Service Agency

Abbreviated 156 Farm Record

 FARM :
 7224

 Prepared :
 8/29/22
 9:27 AM

 Crop Year :
 2022

			NOTES				
			NOTES				
			NOTES				
Tract Number	: 7030		NOTES				
	A REAL PROPERTY AND A REAL	SEC 8 98 67	NOTES				
Description	: E 1/2 SE on : SOUTH I	DAKOTA/CHARLES MIX	NOTES				
Description FSA Physical Location ANSI Physical Location	: E 1/2 SE on : SOUTH I ion : SOUTH I		NOTES				
Description FSA Physical Locatio ANSI Physical Locat BIA Unit Range Num	: E 1/2 SE on : SOUTH I ion : SOUTH I ber :	DAKOTA/CHARLES MIX DAKOTA/CHARLES MIX		d fields			
Description FSA Physical Locatio ANSI Physical Location BIA Unit Range Num HEL Status	E 1/2 SE on : SOUTH I ion : SOUTH I ber : : NHEL: N	DAKOTA/CHARLES MIX DAKOTA/CHARLES MIX o agricultural commodity pla	anted on undetermine	d fields			
Description FSA Physical Locatio ANSI Physical Location BIA Unit Range Num HEL Status Wetland Status	: E 1/2 SE on : SOUTH I ion : SOUTH I ber : : NHEL: N : Tract cor	DAKOTA/CHARLES MIX DAKOTA/CHARLES MIX	anted on undetermine	d fields			
Description FSA Physical Locatio ANSI Physical Locati BIA Unit Range Num HEL Status Wetland Status	: E 1/2 SE on : SOUTH I ion : SOUTH I ber : : NHEL: N : Tract cor : None	DAKOTA/CHARLES MIX DAKOTA/CHARLES MIX o agricultural commodity pla ntains a wetland or farmed v	anted on undetermine- wetland	d fields			
Description FSA Physical Location ANSI Physical Location BIA Unit Range Num HEL Status Wetland Status WL Violations	: E 1/2 SE on : SOUTH I ion : SOUTH I ber : : NHEL: N : Tract cor : None	DAKOTA/CHARLES MIX DAKOTA/CHARLES MIX o agricultural commodity pla	anted on undetermine- wetland	d fields			
Description FSA Physical Location ANSI Physical Location BIA Unit Range Num HEL Status Wetland Status WL Violations Owners	: E 1/2 SE on : SOUTH I ion : SOUTH I ber : : NHEL: N : Tract cor : None : VANVUU :	DAKOTA/CHARLES MIX DAKOTA/CHARLES MIX o agricultural commodity pla ntains a wetland or farmed v	anted on undetermine- wetland	d fields			
Fract Number Description FSA Physical Location ANSI Physical Location BIA Unit Range Num HEL Status Wetland Status WL Violations Owners Other Producers Recon ID	: E 1/2 SE on : SOUTH I ion : SOUTH I ber : : NHEL: N : Tract cor : None : VANVUU	DAKOTA/CHARLES MIX DAKOTA/CHARLES MIX o agricultural commodity pla ntains a wetland or farmed v	anted on undetermine wetland				
Description FSA Physical Location ANSI Physical Location BIA Unit Range Num HEL Status Wetland Status WL Violations Dwners Other Producers	: E 1/2 SE on : SOUTH I ion : SOUTH I ber : : NHEL: N : Tract cor : None : VANVUU :	DAKOTA/CHARLES MIX DAKOTA/CHARLES MIX o agricultural commodity pla ntains a wetland or farmed v	anted on undetermine wetland & TRUST Tract Land Data	a			Sugarcane
Description FSA Physical Location ANSI Physical Location BIA Unit Range Num HEL Status Wetland Status WL Violations Dwners Other Producers	: E 1/2 SE on : SOUTH I ion : SOUTH I ber : : NHEL: N : Tract cor : None : VANVUU :	DAKOTA/CHARLES MIX DAKOTA/CHARLES MIX o agricultural commodity pla ntains a wetland or farmed v	anted on undeterminer wetland G TRUST Tract Land Data	a WRP	CRP	GRP	Sugarcane
Description FSA Physical Location ANSI Physical Location BIA Unit Range Num HEL Status Wetland Status WL Violations Owners Other Producers Recon ID	: E 1/2 SE on : SOUTH I ion : SOUTH I ber : : NHEL: N : Tract cor : None : VANVUU : : None	DAKOTA/CHARLES MIX DAKOTA/CHARLES MIX o agricultural commodity plantains a wetland or farmed v JREN REVOCABLE LIVING	anted on undetermine wetland & TRUST Tract Land Data	a	CRP 0.00	0.00	0.00
Description FSA Physical Location ANSI Physical Location BIA Unit Range Num HEL Status Wetland Status WL Violations Owners Other Producers Recon ID	: E 1/2 SE on : SOUTH I ion : SOUTH I ber : : NHEL: N : Tract cor : None : VANVUU : : None : None	DAKOTA/CHARLES MIX DAKOTA/CHARLES MIX o agricultural commodity pla ntains a wetland or farmed v JREN REVOCABLE LIVING	anted on undetermine wetland & TRUST Tract Land Data WBP 0.00	a WRP			

SOUTH DAKOTA



A United States Department of Agriculture Farm Service Agency

Abbreviated 156 Farm Record

		DCP C	rop Data	Part and a second	S. Martin	Contracting of Street	
ract 7030 Continue	ed						
Стор Name		Base Acı	res CC	C-505 CRP Reduction Acres	PL	C Yield	
Corn		15.8	30	0.00		127	
Grain Sorghum		19.8	30	0.00		53	
Soybeans		14.2	20	0.00		42	
TOTAL		49.	80	0.00			
			NOTES				
					A CORDER	ANTENNO ANTE	-
Tract Number	: 8088				f distance	48.248.357.853	
Description	• • • •	n 17 98 67					
FSA Physical Locatio	on : SOUTH	DAKOTA/CHARLES MIX					
ANSI Physical Locat		DAKOTA/CHARLES MIX					
BIA Unit Range Num	ber :						
HEL Status	: NHEL: N	lo agricultural commodity pla	anted on undeter	mined fields			
HEL Status Wetland Status		lo agricultural commodity pla ntains a wetland or farmed v		mined fields			
Wetland Status	: Tract cor	lo agricultural commodity plant ntains a wetland or farmed v		mined fields			
Wetland Status WL Violations	: Tract cor : None	ntains a wetland or farmed v	vetland	mined fields			
Wetland Status WL Violations Owners	: Tract cor : None : VANVUU		vetland	mined fields			
Wetland Status WL Violations Owners Other Producers	: Tract cor : None : VANVUU : None	ntains a wetland or farmed v	vetland	mined fields			
Wetland Status WL Violations Owners	: Tract cor : None : VANVUU	ntains a wetland or farmed v	vetland				
Wetland Status WL Violations Owners Other Producers Recon ID	: Tract cor : None : VANVUU : None : None	ntains a wetland or farmed v	vetland		CRP	GRP	
Wetland Status WL Violations Owners Other Producers Recon ID Farm Land	: Tract cor : None : VANVUU : None : None Cropland	ntains a wetland or farmed v	TRUST	Data	CRP 0.00	0.00	0.00
Wetland Status WL Violations Owners Other Producers Recon ID	: Tract cor : None : VANVUU : None : None Cropland 59.93 Other	ntains a wetland or farmed v JREN REVOCABLE LIVING DCP Cropland	TRUST Tract Land WBP 0.00	Data WRP 0.00			0.00 Broken Fro Native Soc
Wetland Status WL Violations Owners Other Producers Recon ID Farm Land 138.31 State Conservation	: Tract cor : None : VANVUU : None : None Cropland 59.93	ntains a wetland or farmed v JREN REVOCABLE LIVING DCP Cropland 59.93	TRUST Tract Land WBP 0.00	Data WRP 0.00	0.00	0.00 DCP Ag. Rel	Sugarcane 0.00 Broken Fro Native Soc 0.00
Wetland Status WL Violations Owners Other Producers Recon ID Farm Land 138.31	: Tract cor : None : VANVUU : None : None Cropland 59.93 Other Conservation	DCP Cropland 59.93 Effective DCP Cropland 59.93	TRUST Tract Land WBP 0.00 Double Croppe 0.00	Data WRP 0.00 ed MPL	0.00 EWP	0.00 DCP Ag. Rel Activity	0.00 Broken Fro Native Soc
Wetland Status WL Violations Owners Other Producers Recon ID Farm Land 138.31 State Conservation	: Tract cor : None : VANVUU : None : None Cropland 59.93 Other Conservation	DCP Cropland 59.93 Effective DCP Cropland 59.93	TRUST Tract Land WBP 0.00 Double Croppe 0.00 Crop Data	Data WRP 0.00 d MPL 0.00	0.00 EWP 0.00	0.00 DCP Ag. Rel Activity 0.00	0.00 Broken Fro Native Soc
Wetland Status WL Violations Owners Other Producers Recon ID Farm Land 138.31 State Conservation	: Tract cor : None : VANVUU : None : None Cropland 59.93 Other Conservation	DCP Cropland 59.93 Effective DCP Cropland 59.93	TRUST Tract Land WBP 0.00 Double Croppe 0.00 Crop Data	Data WRP 0.00 MPL 0.00 CC-505 CRP Reduction Acres	0.00 EWP 0.00	0.00 DCP Ag. Rel Activity 0.00	0.00 Broken Fro Native Soc
Wetland Status WL Violations Owners Other Producers Recon ID Farm Land 138.31 State Conservation 0.00	: Tract cor : None : VANVUU : None : None Cropland 59.93 Other Conservation	DCP Cropland 59.93 Effective DCP Cropland 59.93 DCP Cropland 59.93 DCP Base Av	TRUST Tract Land WBP 0.00 Double Croppe 0.00 Crop Data	Data WRP 0.00 MPL 0.00	0.00 EWP 0.00	0.00 DCP Ag. Rel Activity 0.00	0.00 Broken Fro Native Soc
Wetland Status WL Violations Owners Other Producers Recon ID Farm Land 138.31 State Conservation 0.00 Crop Name Corn	: Tract cor : None : VANVUU : None : None Cropland 59.93 Other Conservation	DCP Cropland DCP Cropland 59.93 Effective DCP Cropland 59.93 DCP DCP 14	Tract Land Tract Land WBP 0.00 Double Croppe 0.00 Crop Data cres	Data WRP 0.00 od MPL 0.00 od MPL 0.00 0.00	0.00 EWP 0.00	0.00 DCP Ag. Rel Activity 0.00	0.00 Broken Fro Native Soc
Wetland Status WL Violations Owners Other Producers Recon ID Farm Land 138.31 State Conservation 0.00 Crop Name	: Tract cor : None : VANVUU : None : None Cropland 59.93 Other Conservation	DCP Cropland DCP Cropland 59.93 Effective DCP Cropland 59.93 DCP DCP Base A 14 17	Vetland TRUST Tract Land WBP 0.00 Double Croppe 0.00 Crop Data cres C 10	Data WRP 0.00 MPL 0.00	0.00 EWP 0.00	0.00 DCP Ag. Rel Activity 0.00	0.00 Broken Fro Native Soc

NOTES

In accordance with Federal civil rights law and U.S. Department of Agriculture (USDA) civil rights regulations and policies, the USDA, its Agencies, offices, and employees, and institutions participating in or administering USDA programs are prohibited from discriminating based on race, color, national origin, religion, sex, gender identity (including gender expression), sexual orientation, disability, age, marital status, family/parental status, income derived from a public assistance program, political beliefs, or reprisal or retaliation for prior civil rights activity, in any program or activity conducted or funded by USDA (not all bases family/parental status, income derived from a public assistance program or incident.

Persons with disabilities who require alternative means of communication for program information (e.g., Braille, large print, audiotape, American Sign Language, etc.) should contact the responsible Agency or USDA's Persons with disabilities who require alternative means of communication for program information (e.g., Braille, large print, audiotape, American Sign Language, etc.) should contact the responsible Agency or USDA's TARGET Center at (202) 720-2600 (voice and TTY) or contact USDA through the Federal Relay Service at (800) 877-8339. Additionally, program information may be made available in languages other than English.

To file a program discrimination complaint, complete the USDA Program Discrimination Complaint Form, AD-3027, found online at <u>http://www.ascr.usda.gov/complaint_filing_cust.html</u> and at any USDA office or write a letter addressed to USDA and provide in the letter all of the information requested in the form. To request a copy of the complaint form, call (866) 632-9992. Submit your completed form or letter to USDA by: (1) a letter addressed to USDA and provide in the letter all of the information requested in the form. To request a copy of the complaint form, call (866) 632-9992. Submit your completed form or letter to USDA by: (1) mail: U.S. Department of Agriculture Office of the Assistant Secretary for Civil Rights 1400 Independence Avenue, SW Washington, D.C. 20250-9410; (2) fax: (202) 690-7442; or (3) e-mail: program.intake@usda.gov. USDA is an equal opportunity provider, employer, and lender.

SCHEDULE B (Continued)

SCHEDULE B, PART II Exceptions

THIS COMMITMENT DOES NOT REPUBLISH ANY COVENANT, CONDITION, RESTRICTION, OR LIMITATION CONTAINED IN ANY DOCUMENT REFERRED TO IN THIS COMMITMENT TO THE EXTENT THAT THE SPECIFIC COVENANT, CONDITION, RESTRICTION, OR LIMITATION VIOLATES STATE OR FEDERAL LAW BASED ON RACE, COLOR, RELIGION, SEX, SEXUAL ORIENTATION, GENDER IDENTITY, HANDICAP, FAMILIAL STATUS, OR NATIONAL ORIGIN.

The Policy will not insure against loss or damage resulting from the terms and provisions of any lease or easement identified in Schedule A, and will include the following Exceptions unless cleared to the satisfaction of the Company:

- Any defect, lien, encumbrance, adverse claim, or other matter that appears for the first time in the Public Records or is created, attaches, or is disclosed between the Commitment Date and the date on which all of the Schedule B, Part I - Requirements are met.
- 2. Rights or claims of parties in possession not shown by the public records.
- Any encroachment, encumbrance, violation, variation, or adverse circumstance affecting the Title that would be disclosed by an accurate and complete land survey of the Land.
- Easements, or claims of easements, not shown by the public records.
- 5. Any llens, or right to a lien, for services, labor, or material heretofore or hereafter furnished, imposed by law and not shown by the public records.
- 6. Subject to any taxes or special assessments which are not shown as existing liens by the records of any taxing authority that levies taxes or assessments on real property or by the public records. Proceedings by a public agency which may result in taxes or assessments, or notice of such proceedings, whether or not shown by the records of such agency or by the public records.
- 7. (a) Unpatented mining claims, title, or interest in any minerals, mineral rights, or related matters, or rights of access and egress, including but not limited to oil, gas, coal, and other hydrocarbons; (b) exceptions, reservations, and restrictions contained in patents or in Acts authorizing the issuance thereof; (c) water rights, claims or title to water, whether or not the matters excepted under (a), (b), or (c) are shown by the public records.
- 8. Subject to any setback lines and utility easements that may exist.
- 9. Rights of tenants in possession under the terms of unrecorded leases.

This page is only a part of a 2016 ALTA® Commitment for Title Insurance issued by Chicago Title Insurance Company. This Commitment is not valid without the Notice; the Commitment to Issue Policy; the Commitment Conditions; Schedule A; Schedule B, Part I - Requirements; and Schedule B, Part II - Requirements; and Schedule B,

Copyright 2006 - 2016 American Land Title Association. All rights reserved.

The use of this Form (or any derivative thereof) is restricted to ALTA licensees and ALTA members in good standing as of the date of use. All other uses are prohibited. Reprinted under license from the American Land Title Association.

SCHEDULE B

(Continued)

10. The 2021 real estate taxes due and payable in 2022 are due and payable as follows:

SE¹/₄, Section 7-98-67 (160 A), assessed to Van Vuuren Rev. Living Trust, Arie & Muriel Trustees, 4214 E. 33rd St., Sioux Falls, SD, Parcel #21.07.4000, tax in the total amount of \$2,128.34-------\$ PAID

E½SE¼, Section 8-98-67 (80 A), assessed to Van Vuuren Rev. Living Trust, Arie & Muriel Trustees, 4214 E. 33rd St., Sloux Falls, SD, Parcel #21.08.4010, tax in the total amount of \$1,004.10------\$PAID

SE¹/₄, ex Lot H-1, 2.46 A & ex Outlot J-1, Section 13-98-67 (152.55 A), assessed to Van Vuuren Rev. Living Trust, Arie & Muriel Trustees, 4214 E. 33rd St., Sioux Falls, SD, Parcel #21.13.4000, tax in the total amount of \$2,211.34------\$ PAID

SW¹/₄, Section 17-98-67 (160 A), assessed to Van Vuuren Rev. Living Trust, Arie & Muriel Trustees, 4214 E. 33rd St., Sioux Falls, SD, Parcel #21.17.3000, tax in the total amount of \$2,070.40-------\$ PAID

Subject to real estate taxes for the 2022 tax year which are not yet due and payable.

- 11. Easement executed by and between Arie Van Vuuren, 1st party, and Rhoda Township, 2nd party, dated November 23, 1991, filed November 24, 1992, at 11:30 o'clock A.M., recorded in Book 39 of Miscellaneous Records, page 450, pertaining to Parcel 1, along with other property, copy attached.
- 12. Manure Easement Agreement executed by Muriel Van Vuuren, grantor, and Coyote Ridge Co-op, Inc., grantee, dated August 4, 2001, filed February 28, 2002, at 4:30 o'clock P.M., recorded in Book 46 of Miscellaneous Records, pages 271-277, pertaining to Parcels 1, 2 and 4, along with other property, copy attached.
- Affidavit executed by Michael J. Whalen, attorney for Charles Mix Electric Association, Inc., referring to numerous unrecorded original Right-of-Way Easements, dated October 12, 2010, filed December 20, 2010, at 8:35 o'clock A.M., recorded in Book 54 of Miscellaneous Records, page 237, along with other property, copy attached.
- 14. Order and Resolution Granting Petition to Vacate Roads executed by Rhoda Township Board of Supervisors, dated May 1, 2018, filed May 7, 2018, at 3:35 o'clock P.M., recorded in Book 62 of Miscellaneous Records, page 101, pertains to Parcel 1, along with other property, copy attached.
- 15. Judgment on Declaration of Taking United States of America, Plaintiff -vs- 72.55 acres of land, more or less, in the Counties of Minnehaha, Hughes, and Charles Mix, State of South Dakota; City of Sioux Falls, etal., Defendants, dated July 22, 1952, filed August 7, 1952, at 8:30 o'clock A.M., recorded in Book 18 of Miscellaneous Records, pages 578-580, pertaining to Parcel 3, along with other property, copy attached.
- Right-of-Way Easement executed by Arie Van Vuren, to Randall Community Water District, dated April 25, 1991, filed February 24, 1992, at 2:00 o'clock P.M., recorded in Book 38 of Miscellaneous Records, page 133, pertaining to Parcel 3, copy attached.

This page is only a part of a 2016 ALTA® Commitment for Title Insurance Issued by Chicago Title Insurance Company. This Commitment is not valid without the Notice; the Commitment to Issue Policy; the Commitment Conditions; Schedule A; Schedule B, Part I - Requirements; and Schedule B, Part II - Exceptions; and a counter-signature by the Company or its issuing agent that may be in electronic form.

Copyright 2006 - 2016 American Land Title Association. All rights reserved.

The use of this Form (or any derivative thereof) is restricted to ALTA licensees and ALTA members in good standing as of the date of use. All other uses are prohibited. Reprinted under license from the American Land Title Association.

(Continued)

- 17. Vested Drainage Right Registration Form Scott Farms Inc., RR 1, Box 101, Geddes, SD, dated June 10, 1992, filed June 11, 1992, at 8:25 o'clock A.M., recorded in Book 38 of Miscellaneous Records, pages 548-549, pertaining to Parcel 3, along with other property, copy attached.
- 18. Right-of-Way Easement executed by Arie V. Van Vuuren, to Randall Community Water District, dated April 22, 1991, filed March 29, 1995, at 2:20 o'clock P.M., recorded in Book 40 of Miscellaneous Records, page 1112, pertaining to Parcel 3, copy attached.
- Right-of-Way Easement executed by Muriel Van Vuuren & Vern Van Vuuren, Trustees Van Vuuren Revocable Living Trust, to Randall Community Water District, dated December 12, 2008, filed March 27, 2009, at 3:00 o'clock P.M., recorded in Book 53 of Miscellaneous Records, page 52, pertaining to Parcels 3 and 4, copy attached.
- 20. Matters concerning the proposed insured which do or may affect title to the subject premises.
- 21. As the proposed insured has not been determined, we reserve the right to add additional exceptions.
- 22. Section line highways by operation of law, South Dakota Code 31-18-1, and unrecorded underground easement, if any.
- 23. Subject to such further matters as may appear of record at the time the final policy is issued.


END OF SCHEDULE B

This page is only a part of a 2016 ALTA® Commitment for Title Insurance issued by Chicago Title Insurance Company. This Commitment is not valid without the Notice; the Commitment to Issue Policy; the Commitment Conditions; Schedule A; Schedule B, Part I - Requirements; and Schedule B, Part II - Exceptions; and a counter-signature by the Company or its issuing agent that may be in electronic form.

Copyright 2006 - 2016 American Land Title Association. All rights reserved.

The use of this Form (or any derivative thereof) is restricted to ALTA licensees and ALTA members in good standing as of the date of use. All other uses are prohibited. Reprinted under license from the American Land Title Association.





523.71 ACRES Charles Mix County Land

lope Christian and Retreat Center

> Bovee Lake State Public Shooting Are

Coyote Ridge Co-Op 🖓

TRACT 1

TERMS: Cash Sale with a 10% non-refundable down payment on sale day and the balance on or before December 30th, 2022. A trustees deed will be provided. Closing costs and title insurance will be split 50/50 between buyer and seller. Buyers will take possession on March 1st, 2023 and will have full operating privileges for the 2023 crop year. Buyer responsible for all 2023 taxes due in 2024. Sold subject to confirmation of the trustees and any easement of record. Wieman Land & Auction Co., Inc. is representing the seller in this transaction. All tracts will be offered individually and not combined!

TRACT 3

"We Sell The Earth And Everything On It!" 800.251.3111 | Marion, SD | WiemanAuction.com Wieman Land & Auction Inc., 44628 SD HWY 44, Marion SD 57043

FRIDAY, NOVEMBER 11TH AT 10:30AM

Auction will be held at the Platte Community Building, Platte, SD

TRACT 4

